

PROPOSED PROJECT HIGHLIGHTS

- Approximately 750 new homes
- Targeting 50% affordable units
- Approximately 310 resident parking spaces
- Maximum of 120 BART rider parking spaces + 80 spaces in the auxiliary parking lots
- Approximately 4,300 square feet of retail and community uses
- Over 55,000 square feet publicly accessible open space
- Connected Ohlone Greenway
- Open space and streetscape upgrades



CONCEPTS SHOWN FOR FEEDBACK ARE PRELIMINARY AND SUBJECT TO CHANGE - FINAL

City/BART Policy Framework

Existing Policies:

- State Assembly Bill 2923
- City/BART Memorandum of Agreement (MOA)
- City Zoning Requirements (R-BMU)
- Joint Vision & Priorities (JVP)
- **BART 2016 Station Access Policy & 2016 TOD Policy**
- City Bike, Pedestrian, Vision Zero Plans

Future Policies:

City Objective Design Standards (ODS)

At least 1,000 bedrooms + 35% affordability

Address climate and affordability crises

Ohlone Greenway Connection

Maximize density and affordability 500-1,200 homes

PROPOSALS TO BE APPROVED BY THE CITY OF BERKELEY AND/OR BART.













P-1

COMMUNITY ENGAGEMENT I Some of Your Input



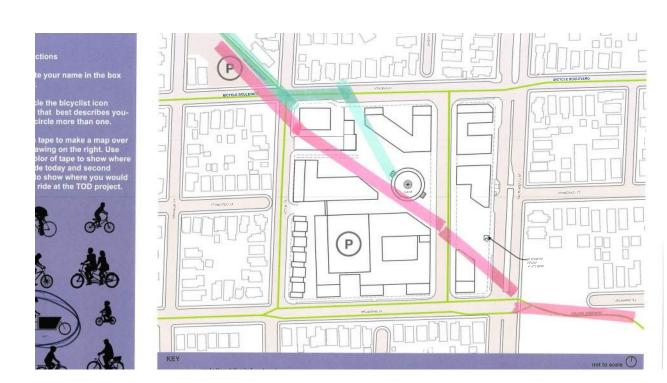




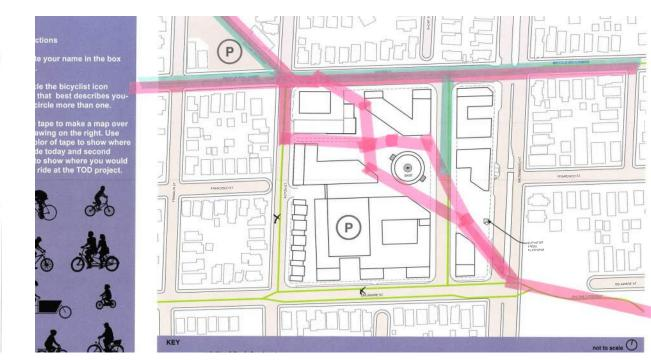


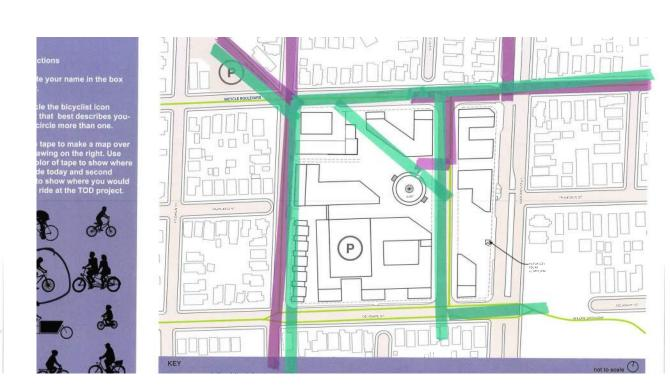




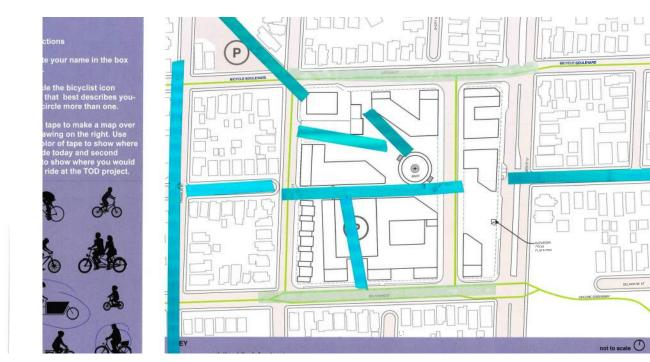






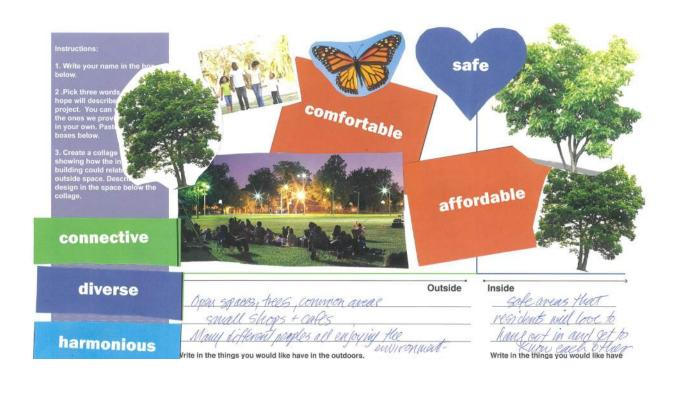














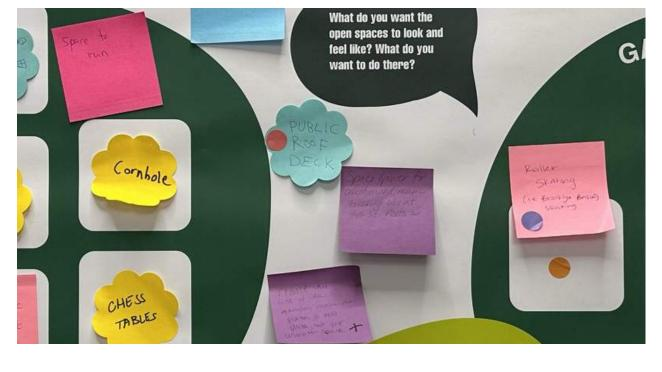




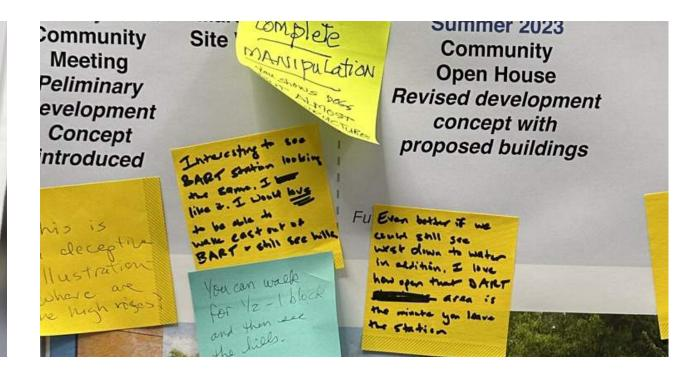


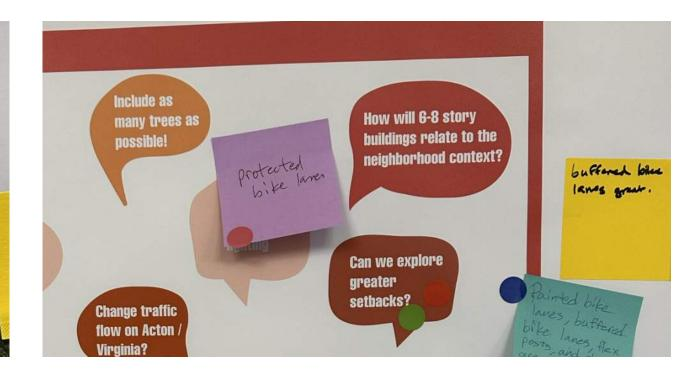






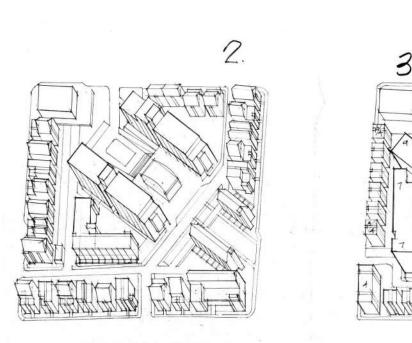


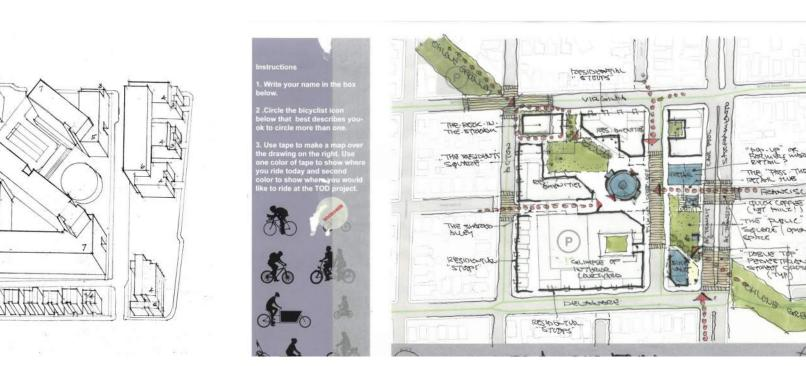






















CONCEPTS SHOWN FOR FEEDBACK ARE PRELIMINARY AND SUBJECT **TO CHANGE - FINAL PROPOSALS** TO BE APPROVED BY THE CITY OF BERKELEY AND/OR BART.

North Berkeley Housing Partners consists of BRIDGE Housing, East Bay **Asian Local Development Corporation** (EBALDC), Insight Housing (formerly Berkeley Food and Housing Project), and AvalonBay Communities.





















50% OF ALL PROPOSED HOMES ARE AFFORDABLE

- Project serves a range of affordability levels
- Exceed RFQ goal of 35% of new housing to be affordable to households earning an average of up to 60% of Area Median Income (AMI)

A PLACE FOR **EVERYONE**

Project includes supportive housing to provide safe homes for vulnerable neighbors, potentially including:

- Formerly homeless individuals & those at-risk of experiencing homelessness
- Veterans
- Seniors
- Transitional-Aged Youth

WHO LIVES IN AFFORDABLE HOUSING?

	MAX INCOME			
	1 PERSON	2 PEOPLE	3 PEOPLE	4 PEOPLE
	(rent)	(rent)	(rent)	(rent)
EXTREMELY LOW INCOME Households earning up to 30% AMI	\$30,000	\$34,290	\$38,580	\$42,840
	(\$750/mo)	(\$803/mo)	(\$964/mo)	(\$1,114/mo)
VERY LOW INCOME Households earning up to 50% AMI	\$50,000	\$57,150	\$64,300	\$71,400
	(\$1,250/mo)	(\$1,339/mo)	(\$1,607/mo)	(\$1,856/mo)
LOW INCOME Households earning up to 80% AMI	\$80,000	\$91,440	\$102,880	\$114,240
	(\$2,000/mo)	(\$2,143/mo)	(\$2,572/mo)	(\$2,971/mo)
MODERATE INCOME Households earning up to 120% AMI	\$119,950	\$137,100	\$154,200	\$171,350
	(\$2,998/mo)	(\$3,427/mo)	(\$3,855/mo)	(\$4,283/mo)



ELEMENTARY SCHOOL TEACHER

ANNUAL INCOME: \$91,000



EMERGENCY MEDICAL TECHNICIAN

ANNUAL INCOME: \$47,000



B & Z, RETIREES LIVING ON **SOCIAL SECURITY**

ANNUAL INCOME: \$38,000



ENTRY LEVEL FIREFIGHTER

ANNUAL INCOME: \$69,000

North Berkeley
Housing Partners

Dla 7/25.

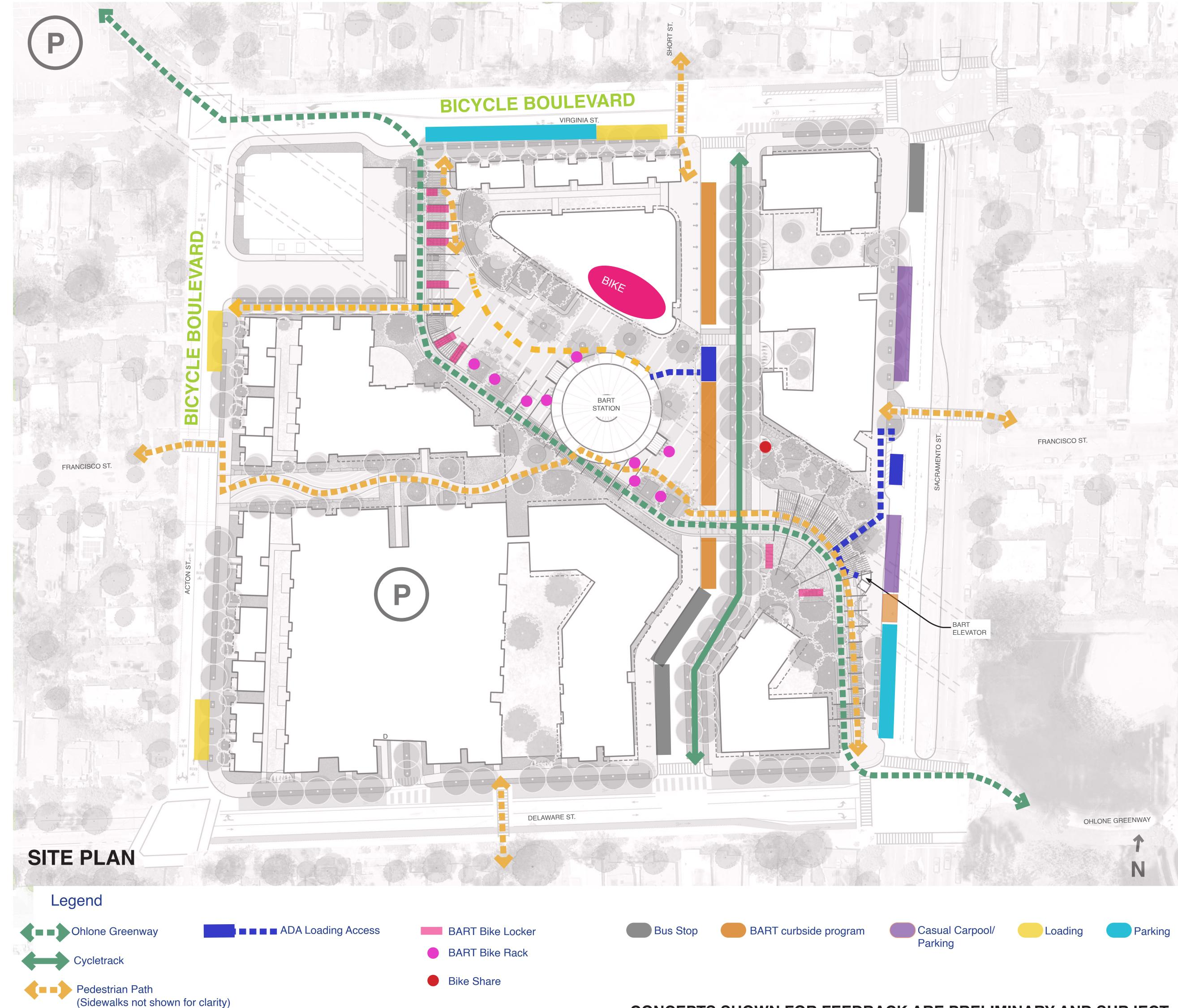
























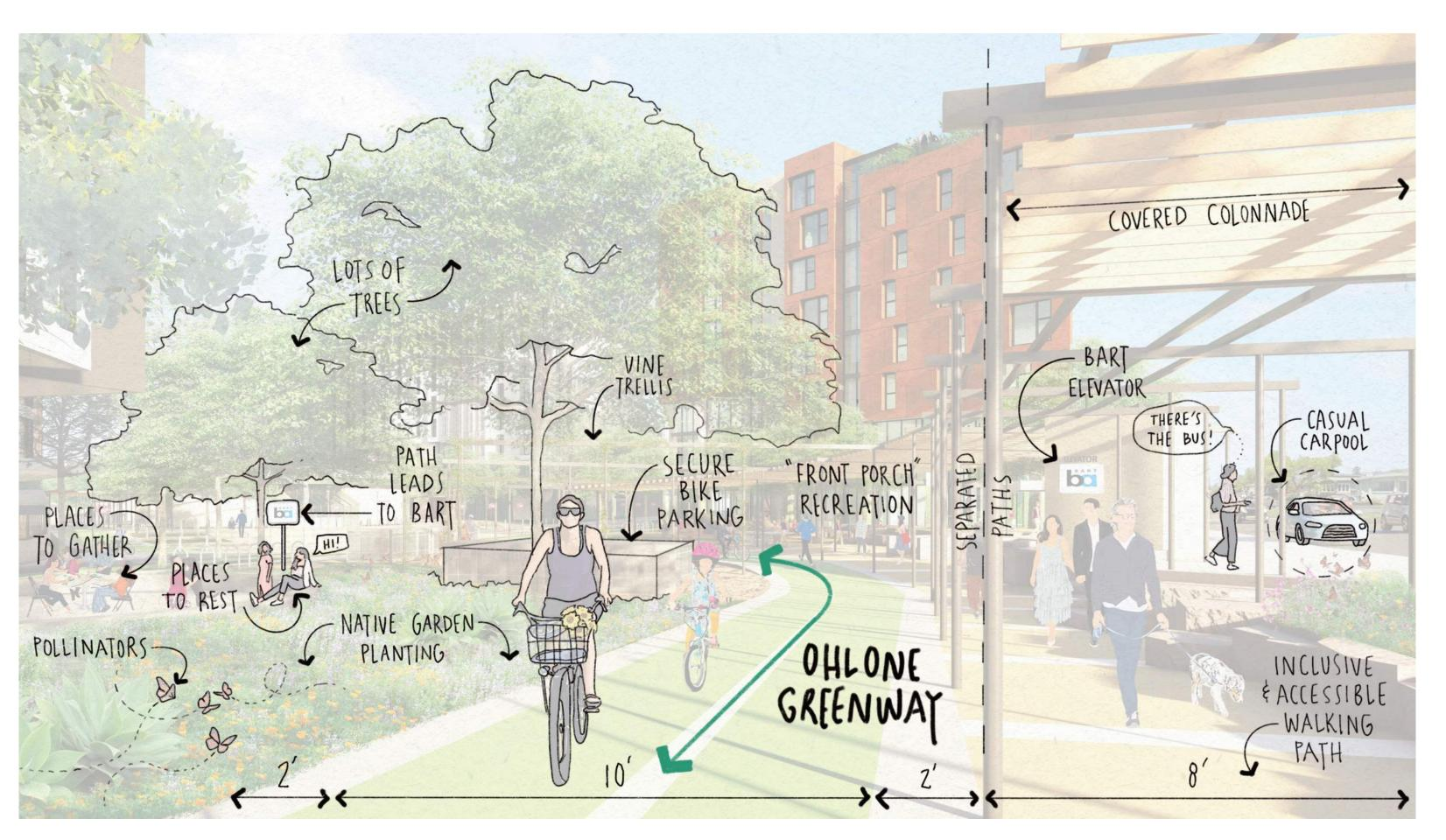




OPEN SPACE I Proposed Open Space

Site Gateway

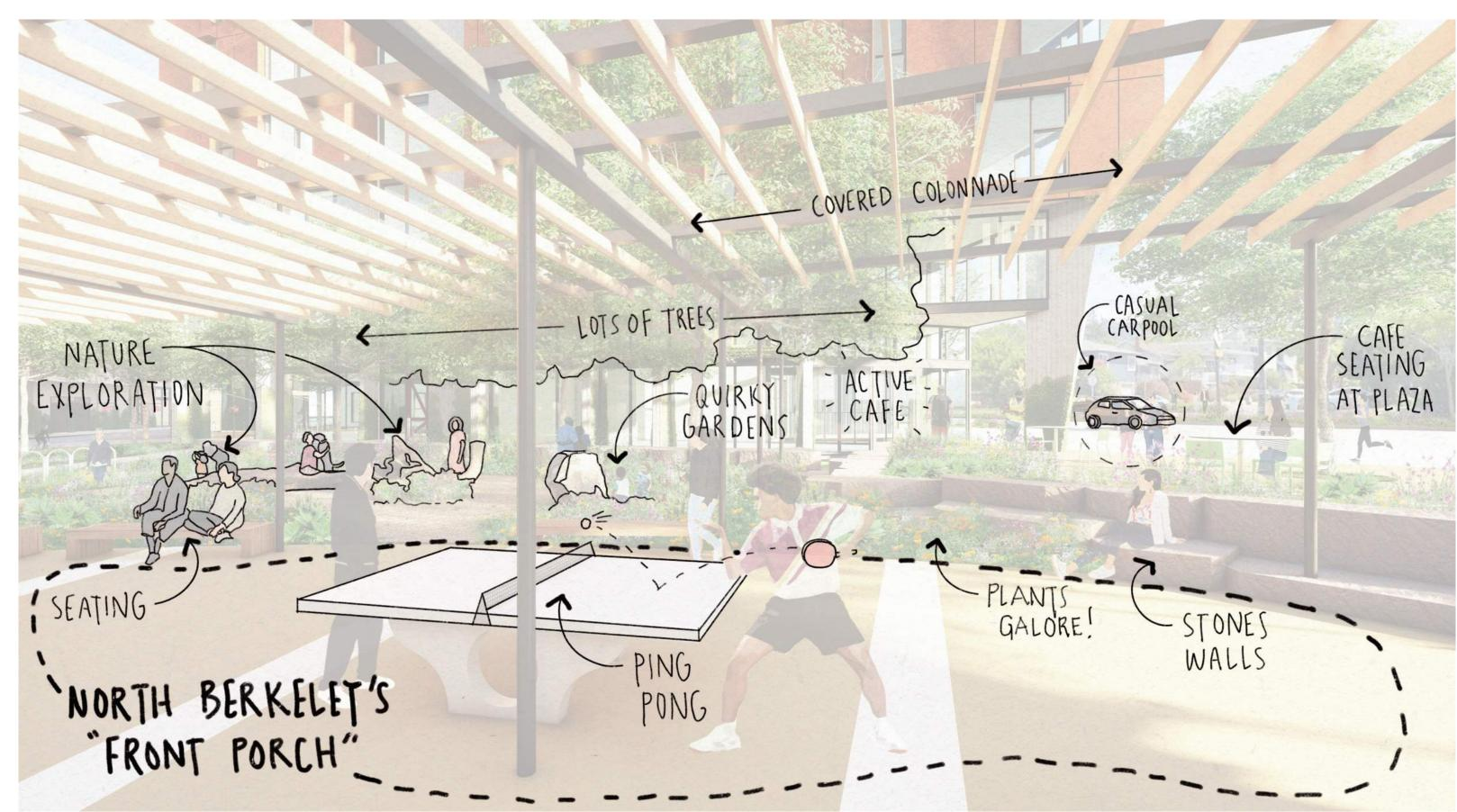






North Berkeleys "Front Porch"













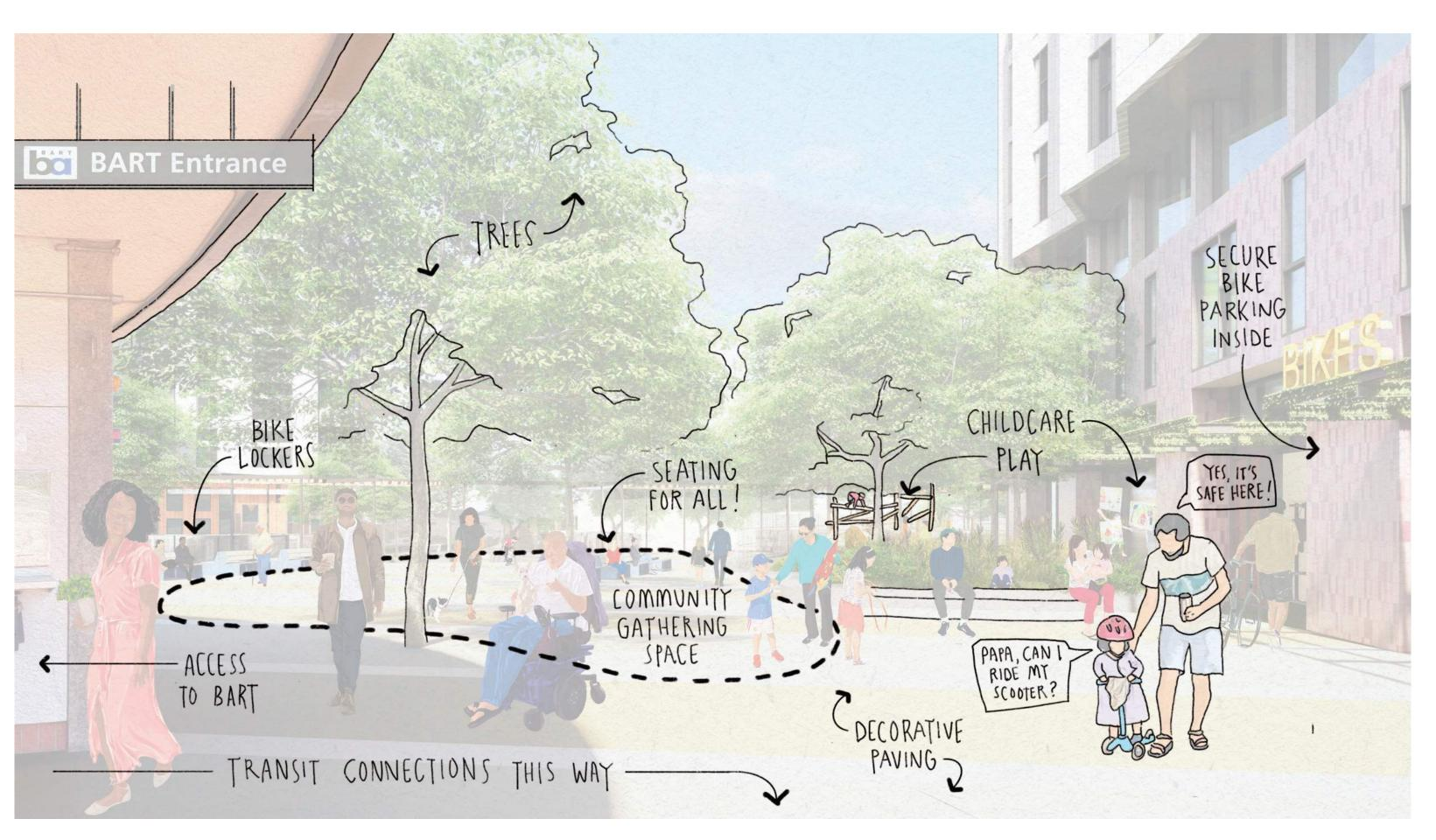




OPEN SPACE I Proposed Open Space

BART Plaza

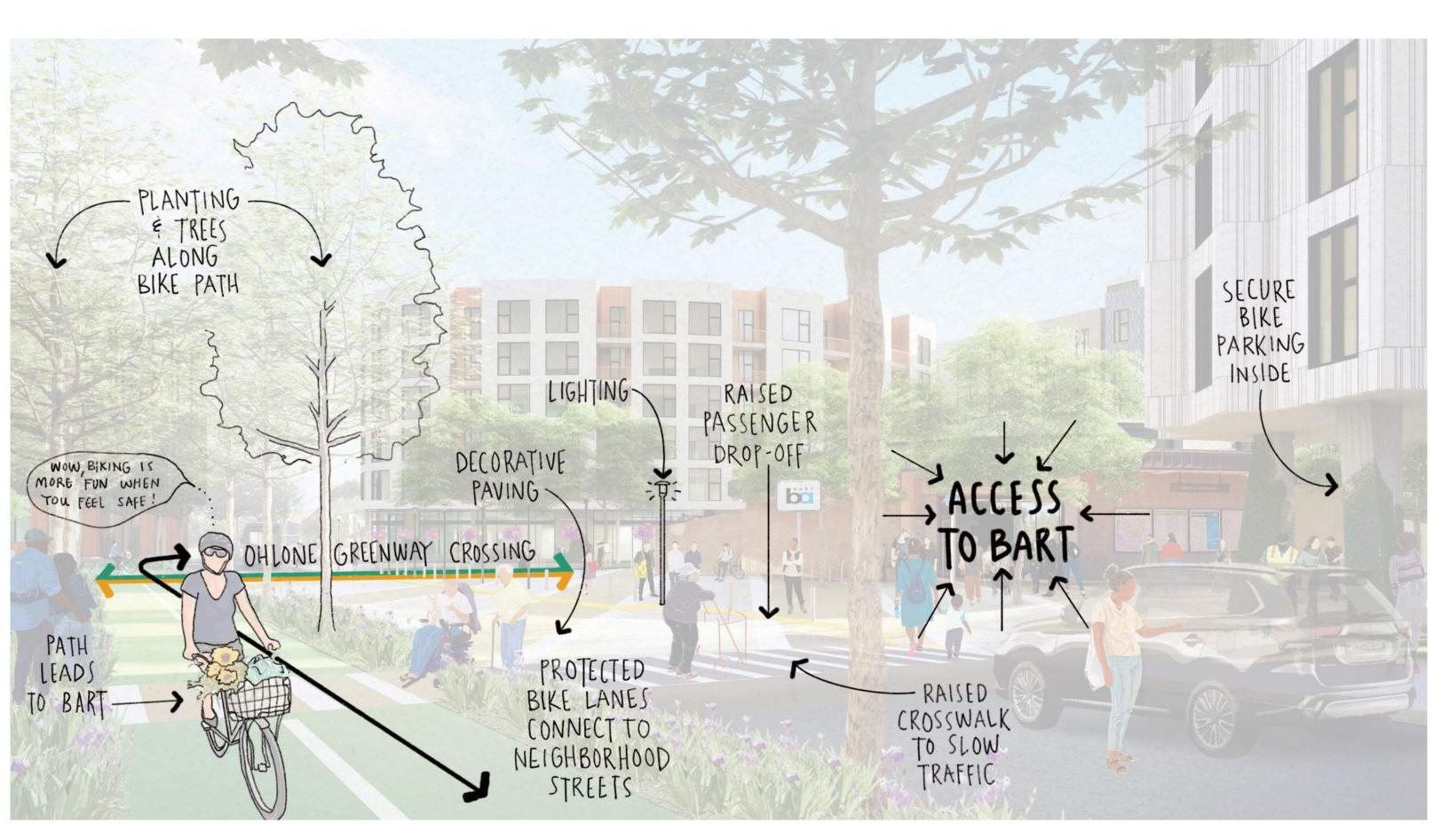






BART Access Road











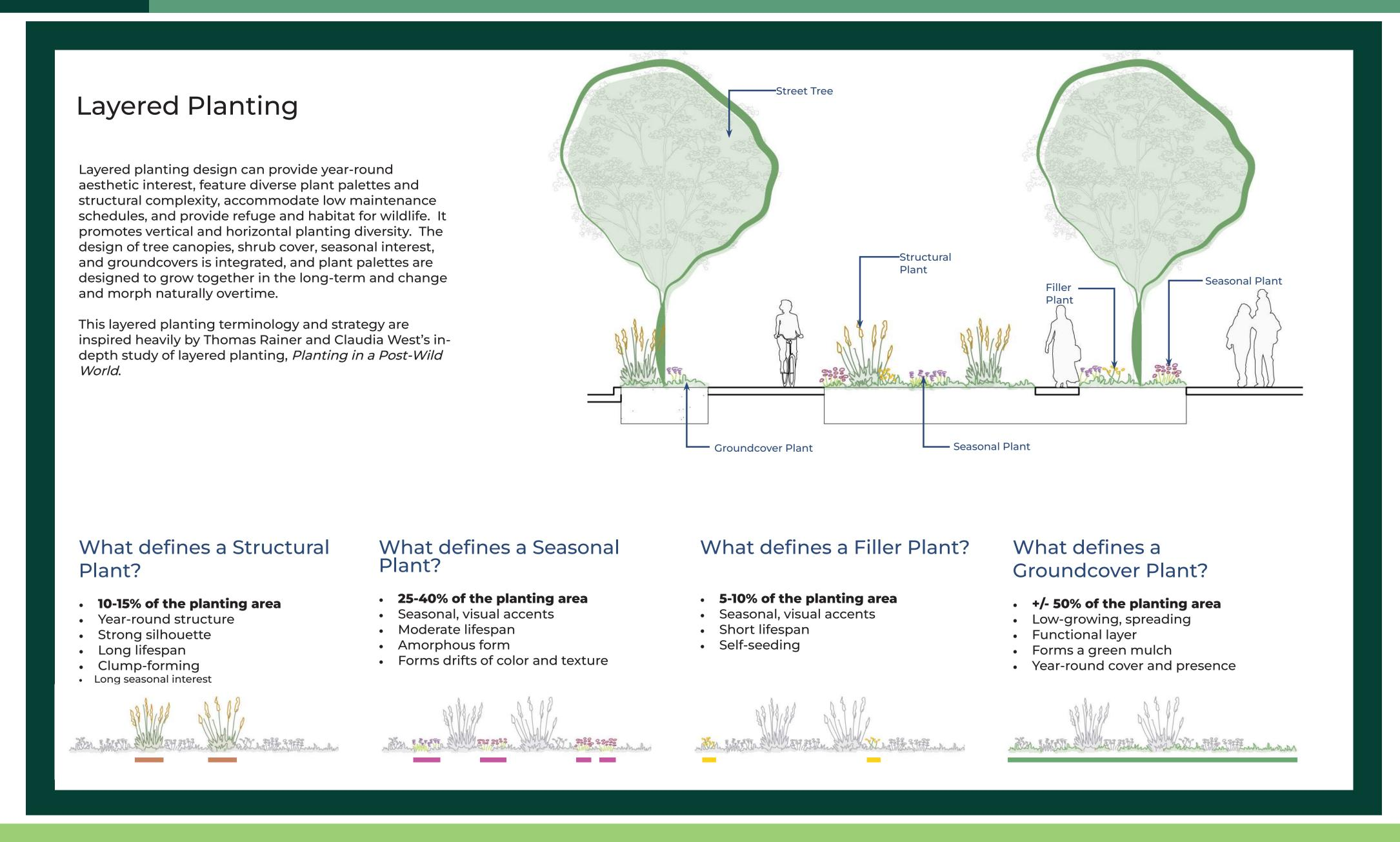








OPEN SPACE | Proposed Planting



Balancing Criteria

Selecting plants for the public realm requires the balancing of durability, aesthetics, wateruse, maintenance expectations, and many other considerations. All plants will be run through a rigorous screening to ensure the best possible long term success. PLANT SHADE & MICROCLIMATE MAINTENANCE CRITERIA

Possible Species

Structural



Agave 'Blue Flame'



Hummingbird sage Salvia spathacea





Foothill sedge Carex tumulicola



Santa barbara daisy-Erigeron karvinskianus



Olea europea



'Walther Funcke' Yarrow- Achillea

Coast live oak-

Quercus agrifolia



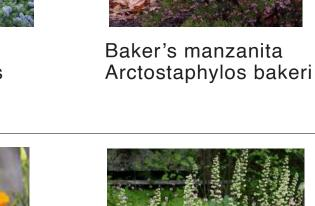



Leatherleaf

Rhamus

Bush monkey flower-Mimulus aurantiacus







Island alum root Heuchera maxima



Western redbud

Cercis occidentalis

Woodland sage



Salvia nemerosa



Western sword fern

Polystichum munitum

Basket grass-Lomandra longifolia



Oakleaf hydrangea Hydrangea



California polypody Polypodium californicum





Cedrus deodara



Umbellularia californica

Acacia cognata

'Cousin itt'



Plum pine Podocarpus



Korean Dogwood Cornus kousa



Chinese foxglove

Rehmannia elata



Geranium x cantabrigiense 'Cambridge'



Autumn sage-

Salvia greggii



Tree houseleeks



Blueberry lily Dianella spp.



California poppy

Eschscholzia

californica

Diamond heights Ceanothus griseus



Hairy canary clover Dorycnium hirsutum



Rock rose Dorycnium hirsutum



Wild strawberry Fragaria californica



Western wild ginger Asarum caudatum



Siberian bugloss

Brunnera

macrophylla

Lily turf Liriope muscari

VERY LOCAL

The plants selected for this project were observed doing well in many of the project's neighbors' yards. It is the design intent to make the planting of the project look and feel like North Berkeley and we know the bar is high!















OPEN SPACE I Proposed Open Space



CONCEPTS SHOWN FOR FEEDBACK ARE PRELIMINARY AND SUBJECT TO CHANGE - FINAL PROPOSALS TO BE APPROVED BY THE CITY OF BERKELEY AND/OR BART.









Open Space that supports neighborhood connection...


GATEWAY GARDEN




SOCIAL PLAZA



CAFE PLAZA



NATURE PLAY



GARDEN PATH

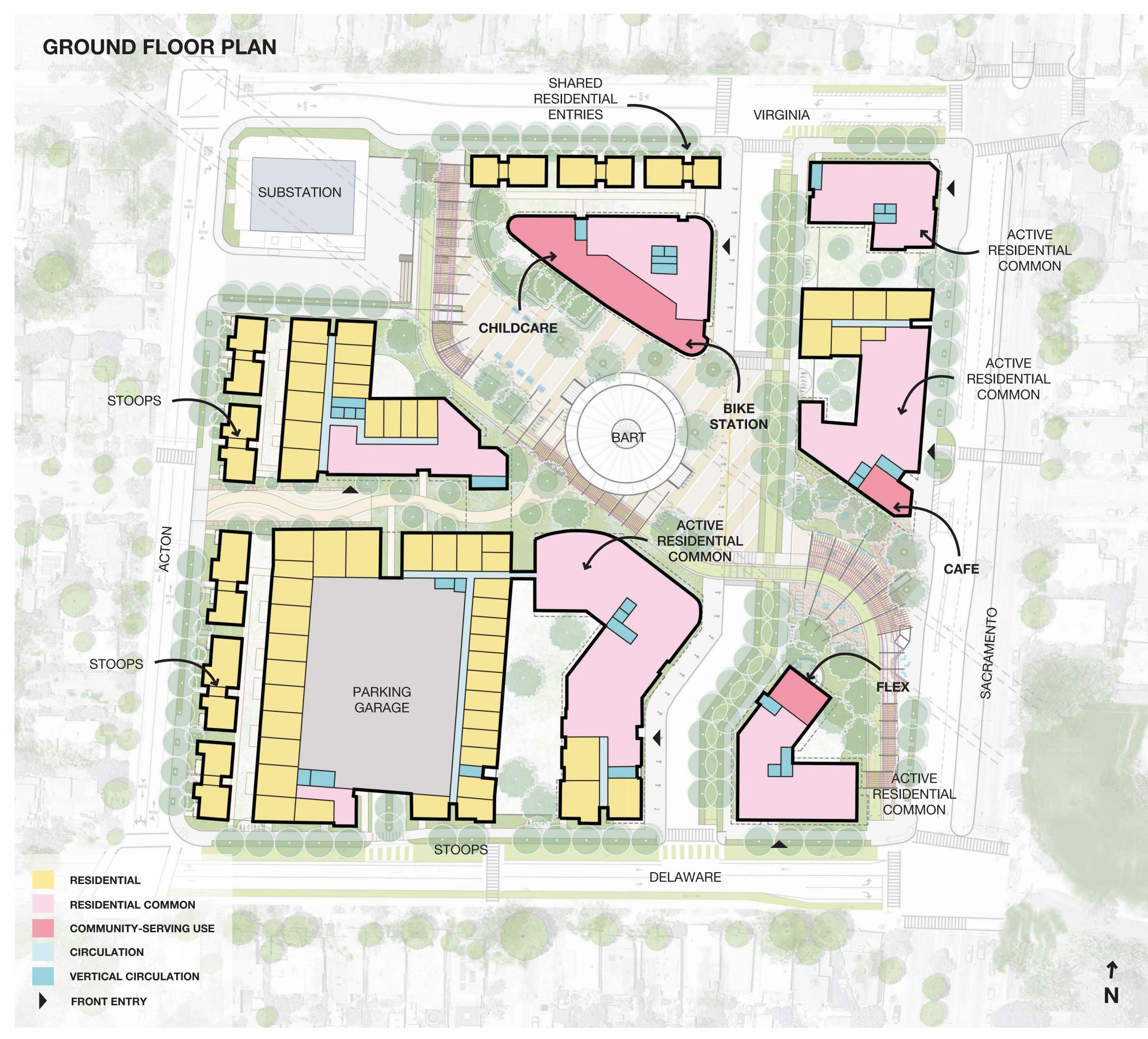


GATHERING PLACE

SCAN TO LEAVE YOUR FEEDBACK!



ARCHITECTURE | ACTIVE GROUND FLOORS **A-1**



Ground floor ideas to support neighborhood connection...




BIKE STATION



ACTIVE RESIDENTIAL COMMON EDGES



CHILD CARE



RESIDENTIAL EDGES W/ STOOPS



CAFE OR CORNER STORE



INDOOR/OUTDOOR **OPPORTUNITIES**

CONCEPTS SHOWN FOR FEEDBACK ARE PRELIMINARY AND SUBJECT TO CHANGE - FINAL PROPOSALS TO BE APPROVED BY THE CITY OF BERKELEY AND/OR BART.







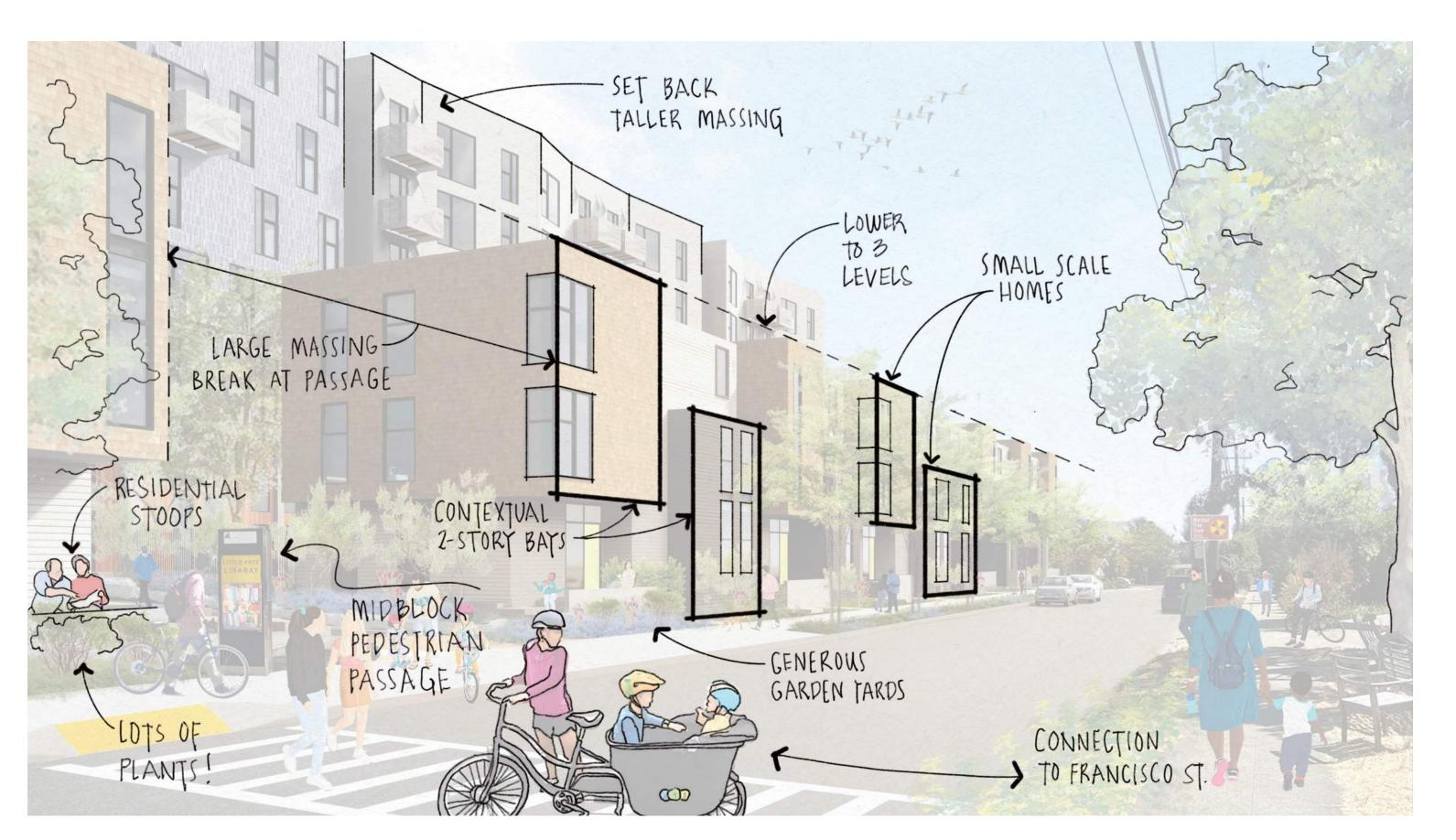


SCAN TO LEAVE YOUR FEEDBACK!



Acton Street

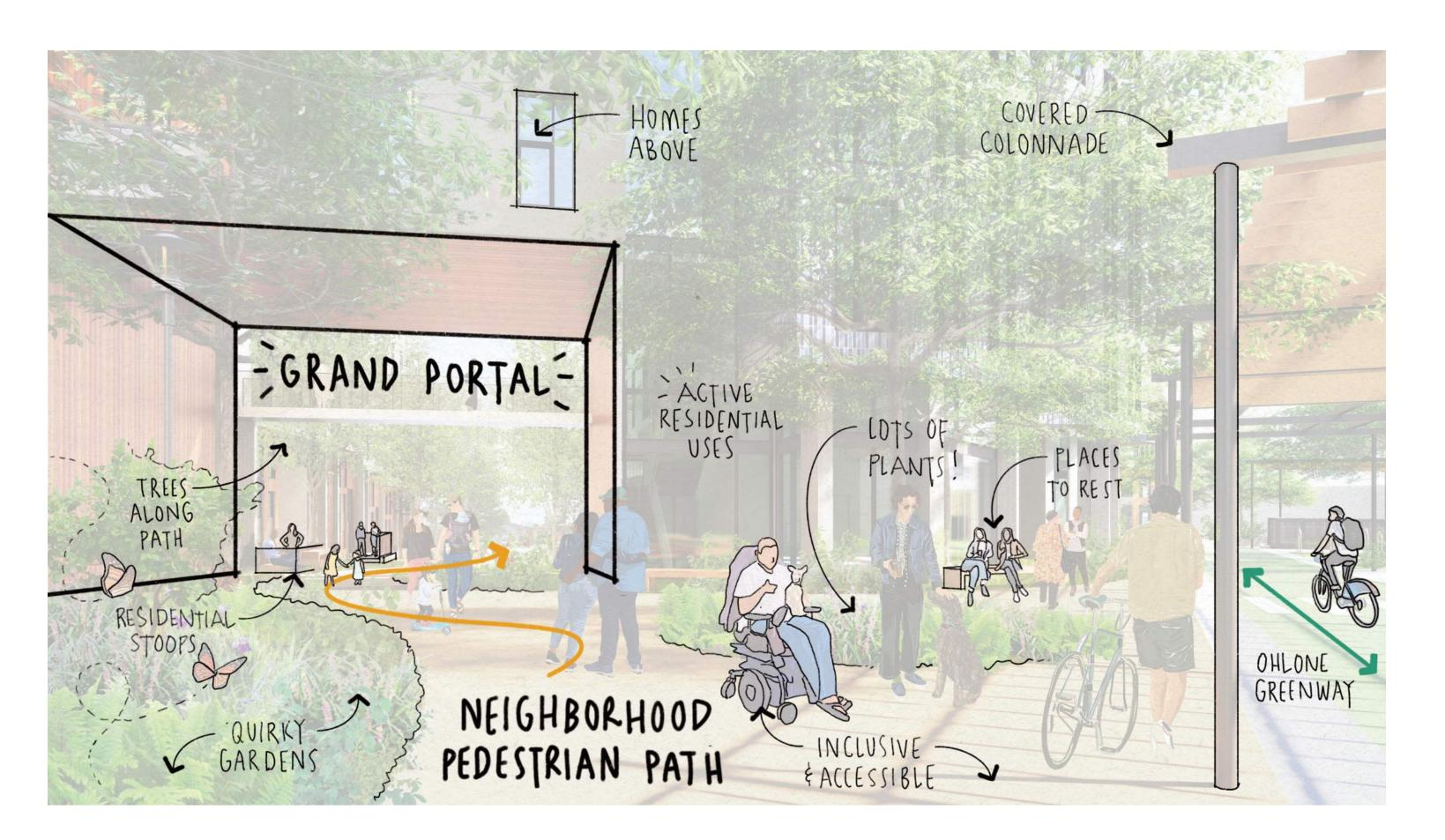






Neighborhood Path to Acton












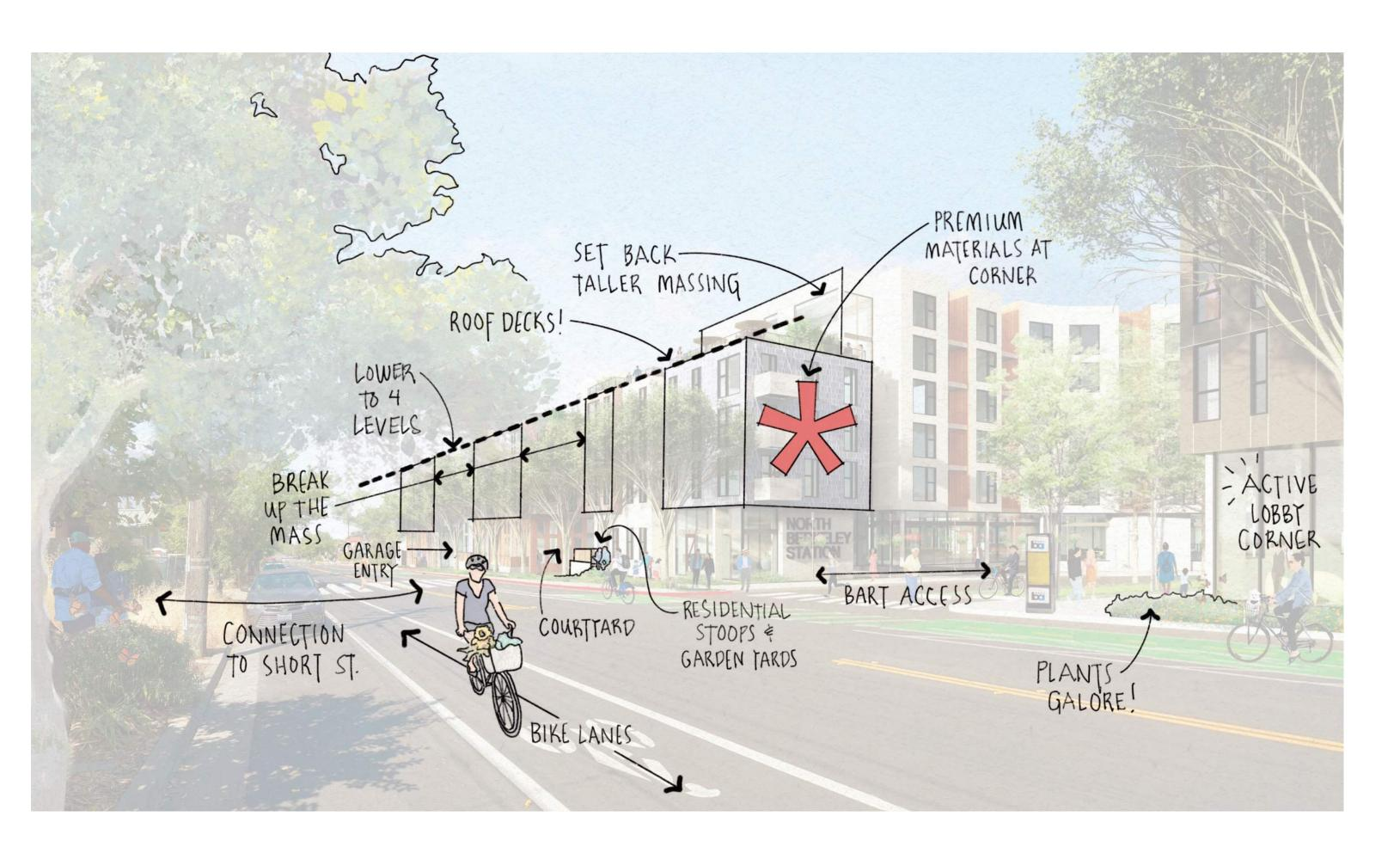







Delaware Street

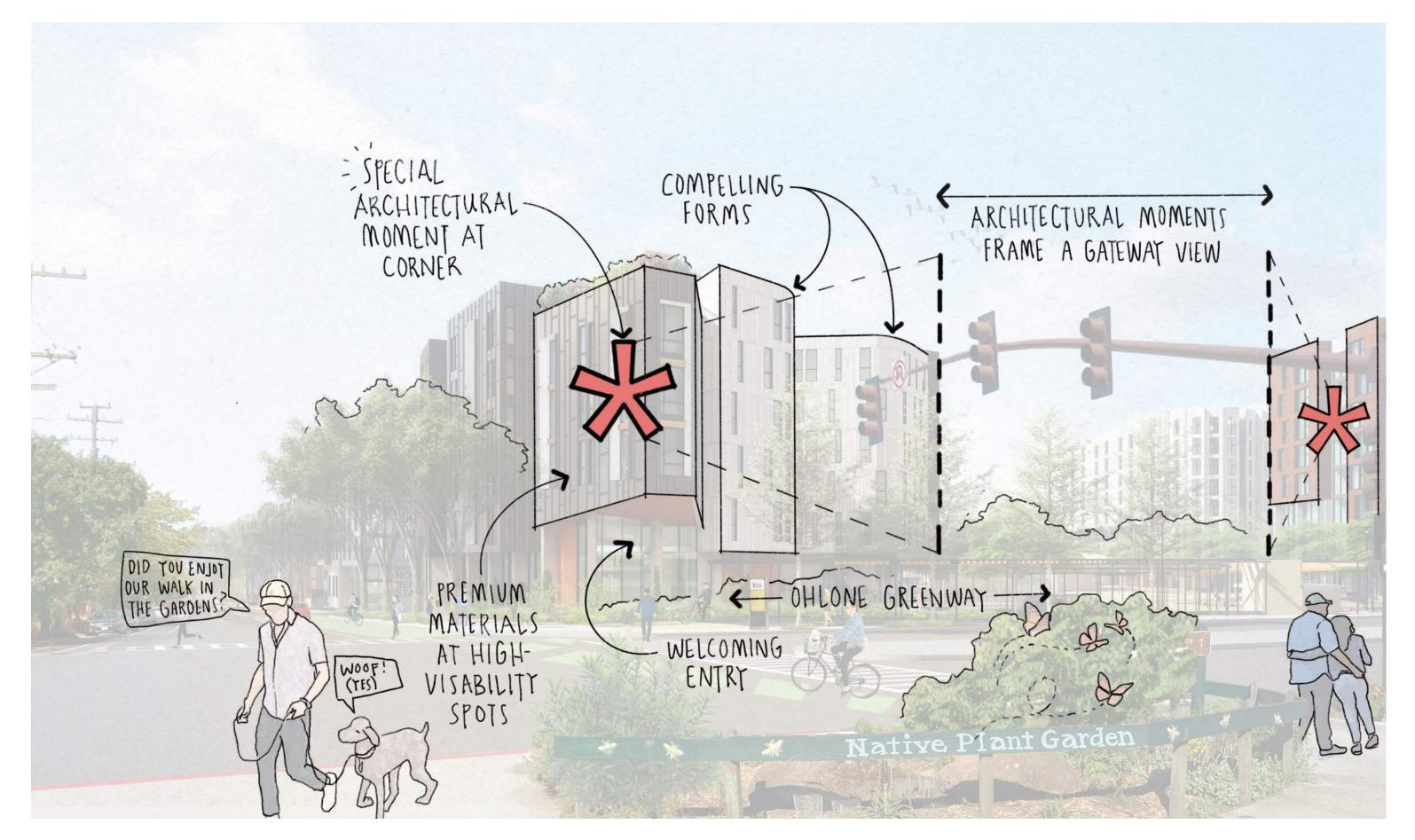






Sacramento & Delaware













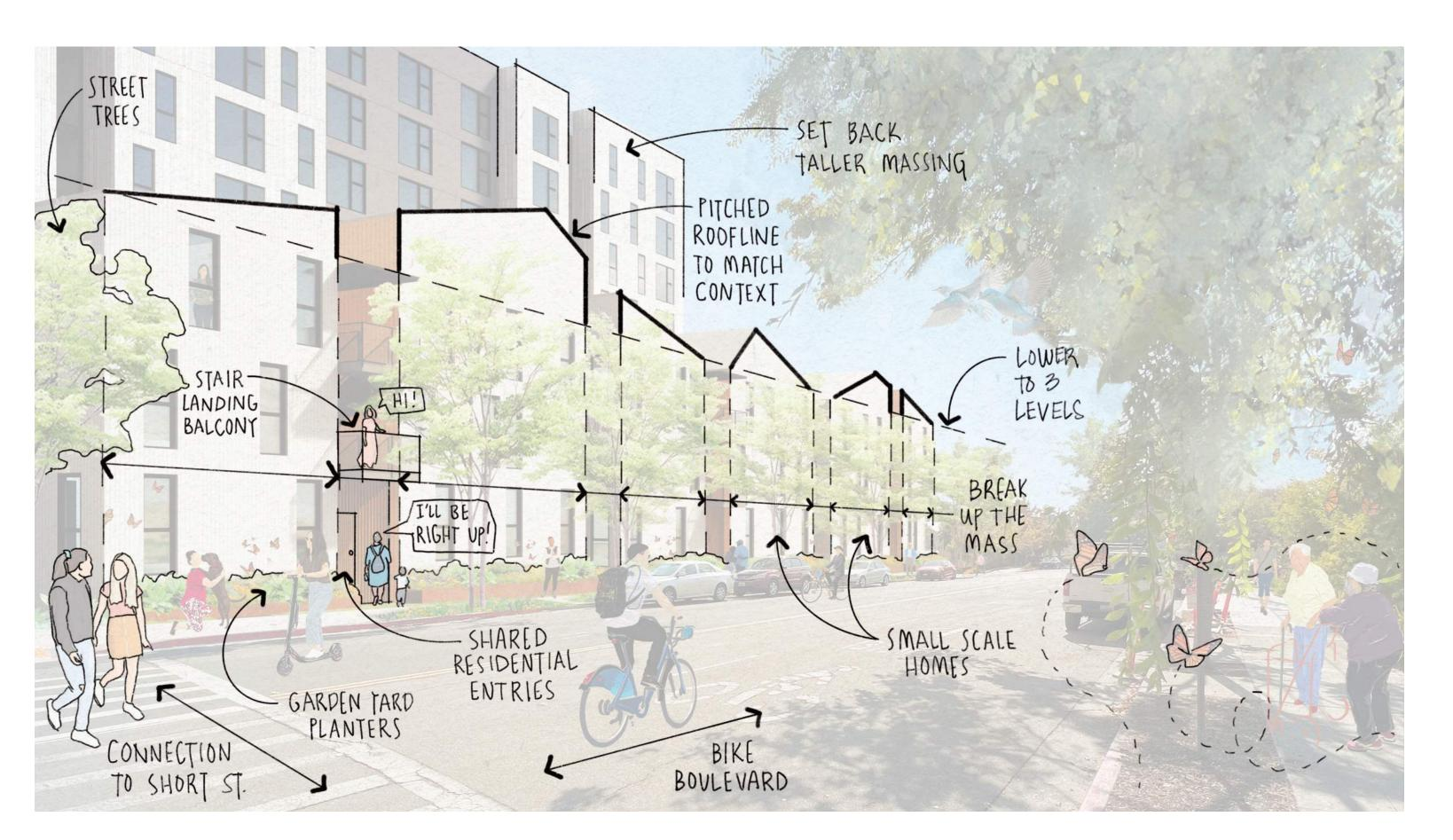







Virginia Street

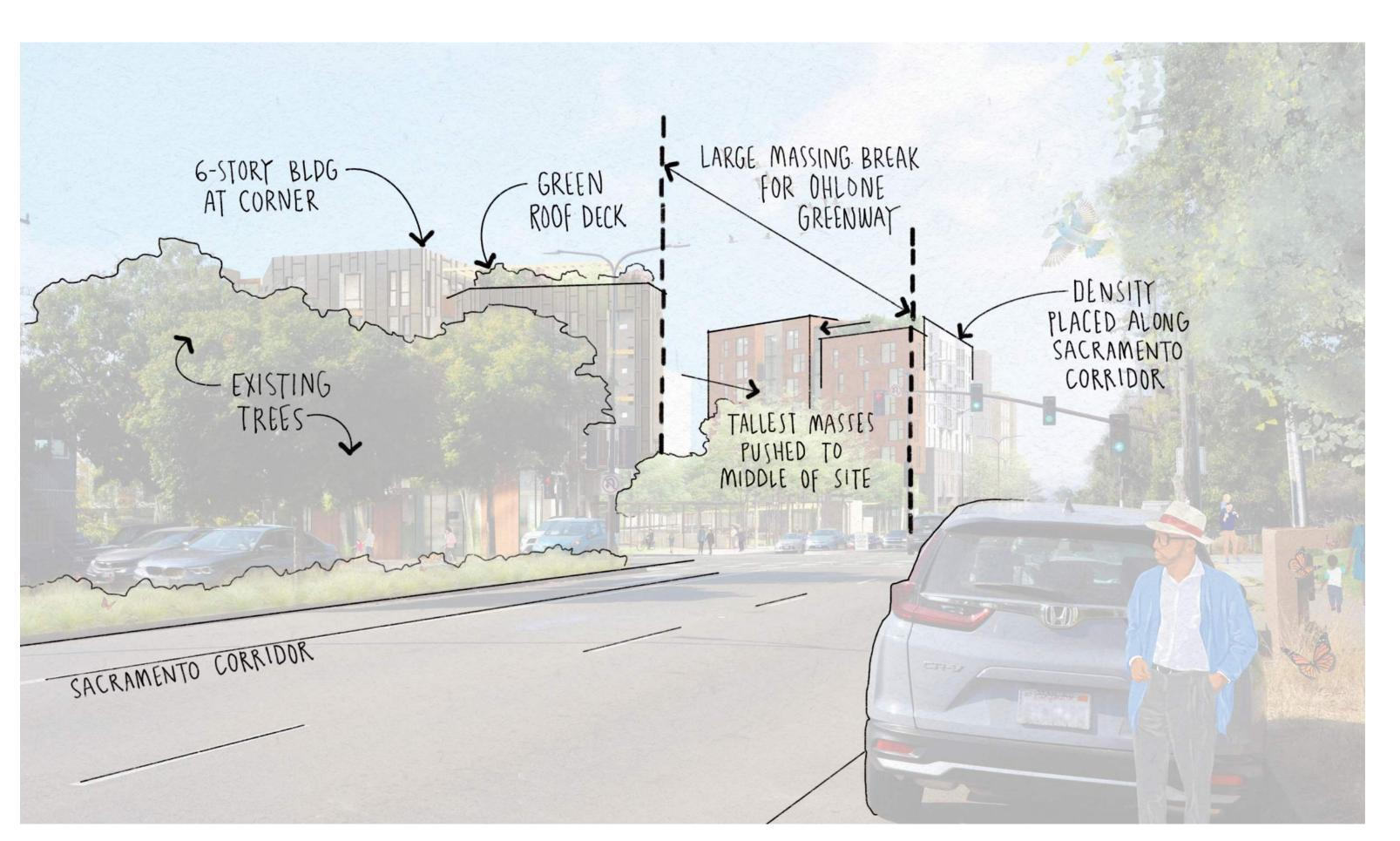






Sacramento Street



















Site Plan





























