

## Berkeley Southside Complete Streets Project

ASUC Local Transportation Working Group November 1, 2021

# **Project Location & Goals**

## **Project Location**



## **Project Goals**

- Safety for all persons walking, riding bicycles, riding transit, or driving, consistent with the City of Berkeley Vision Zero traffic safety policy
- Transit reliability and travel times consistent with the City of Berkeley General Plan Transportation Element Policy T-4 "Transit-First"
- Economic and cultural vitality of Berkeley's Southside neighborhood consistent with the Economic Development goals of the City of Berkeley Southside Plan.

## **Detailed Public Engagement Timeline**

- **Design Alternatives:** Presenting and seeking input on the four corridors
  - Transportation Commission #1 (10/21/21)
  - Online Public Survey #1 Opens (10/27/21)
  - Institutional Stakeholder Group Meetings (10/29/21)
  - Small-group public stakeholder meetings (as-needed in October & November)
  - Online Public Open House #1 (11/10/21)

- Preferred Alternative: Seeking input on selection
  - Transportation Commission #2 report back on Public Engagement and Open House #1; preliminary recommendation to Council (11/18/21)
  - Institutional Stakeholder Group Meetings (TBD November & December)
  - Small-group public stakeholder meetings (as-needed in November & December)

## **Detailed Public Engagement Timeline (tentative)**

- Preferred Alternative: Presenting & closing the public engagement loop
  - Institutional Stakeholder Groups Meeting (week of 1/10/22)
  - Online Public Open House #2 (week of 1/17/22)
  - Online Public Survey Closes (week of 1/24/22)
  - Small-group public stakeholder meetings (as-needed in January)

- Conceptual Design: Approval
  - Transportation Commission #3 report back on Public Engagement process and request for recommendation to Council (1/20/22)
  - Berkeley City Council anticipated approval (2/22/22)

# **Design Concepts**

## **Design Concepts**

### Bancroft Way

• Three Options

### Fulton Street

• Three Options

### Dana Street

One Option – AC Transit Concept

### Telegraph Avenue

• Four Options

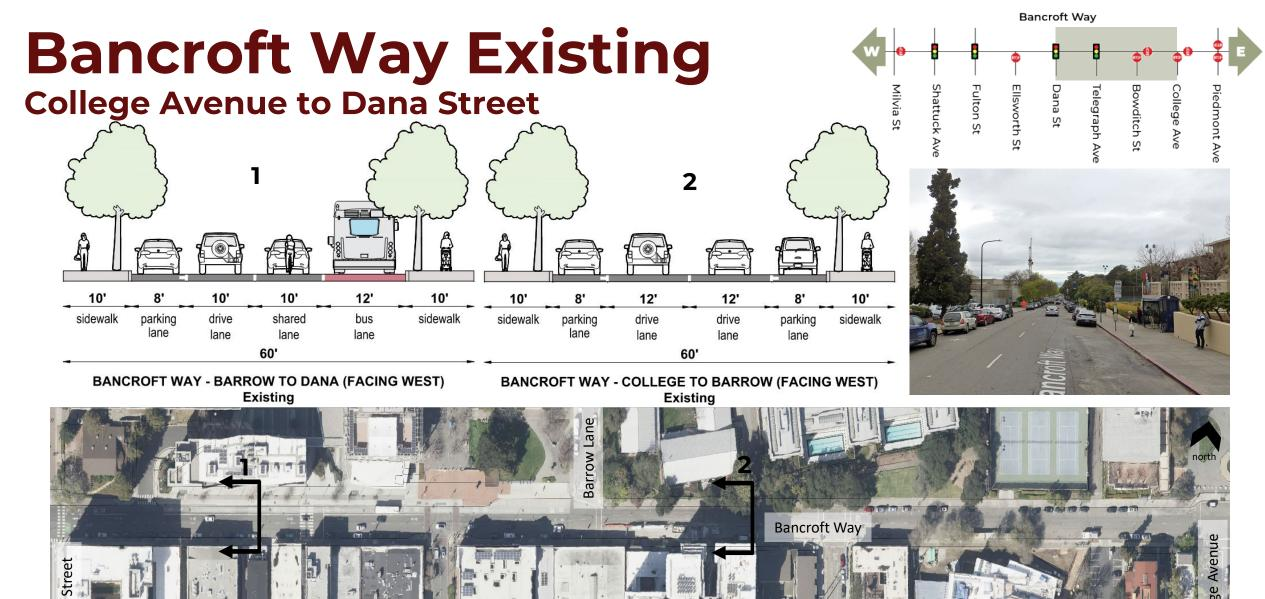
## Bancroft Way Project Area Piedmont Avenue to Milvia Street



### **Project area**

\_\_\_\_\_j

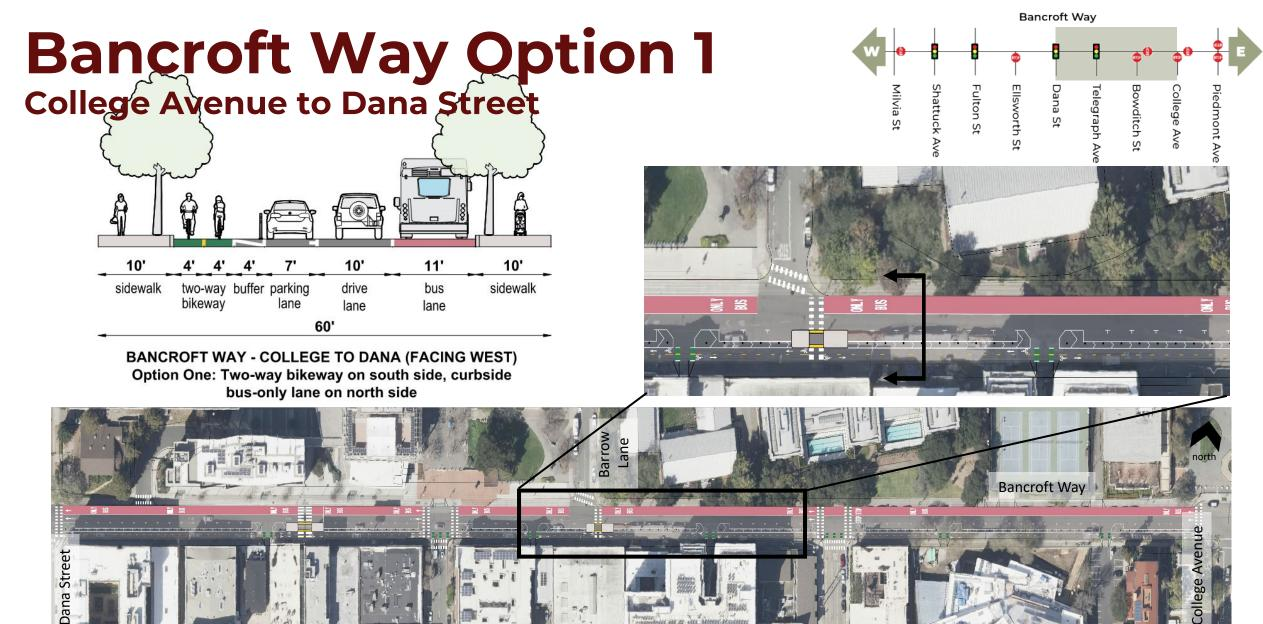
Areas highlighted in presentation; concepts to be applied along entire corridor



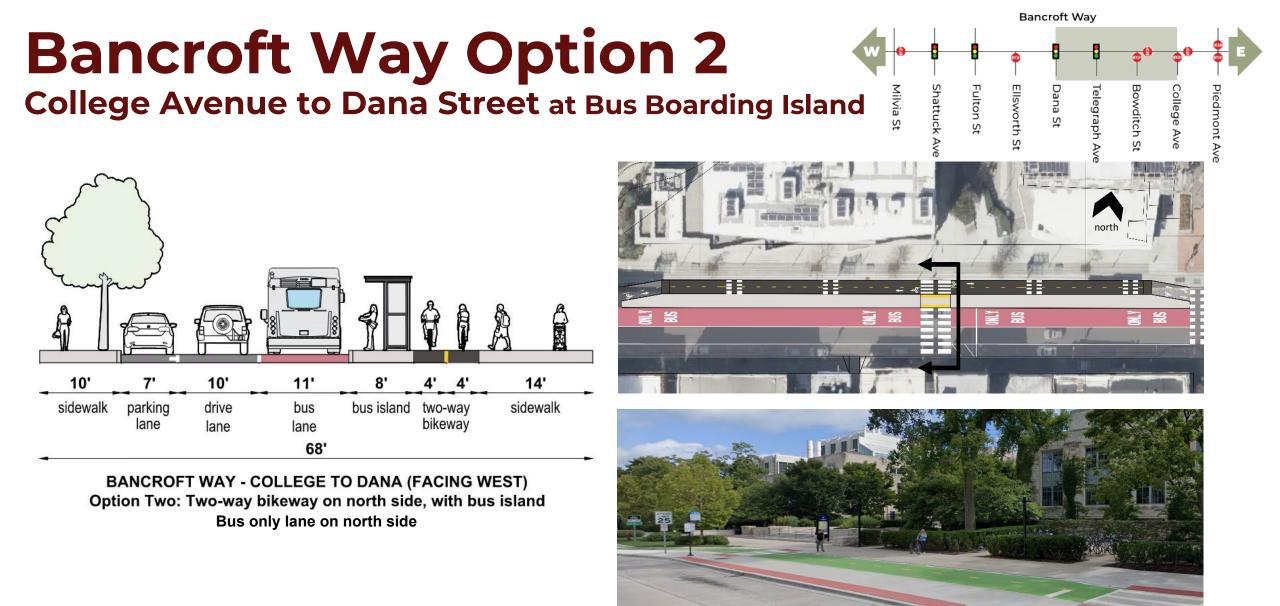
Dana

**Berkeley Southside Complete Streets** 

ege

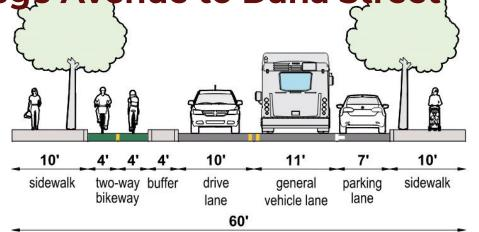




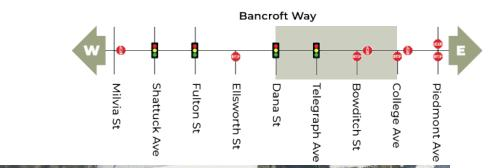


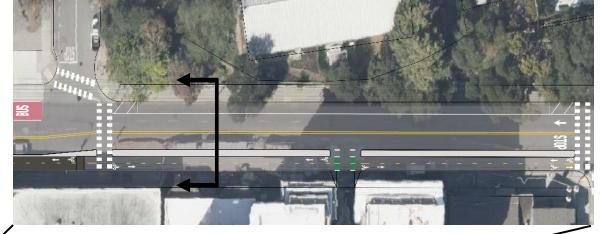
Berkeley Southside Complete Streets **CONCEPT ONLY - NOT FOR CONSTRUCTION** 





BANCROFT WAY - COLLEGE TO DANA (FACING WEST) Option Three: Two-way bikeway on south side, two-way vehicular traffic, curbside parking/loading



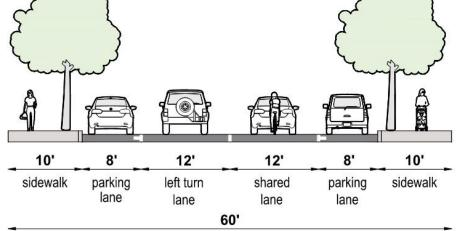




**CONCEPT ONLY – NOT FOR CONSTRUCTION** 


## **Bancroft Way Existing**

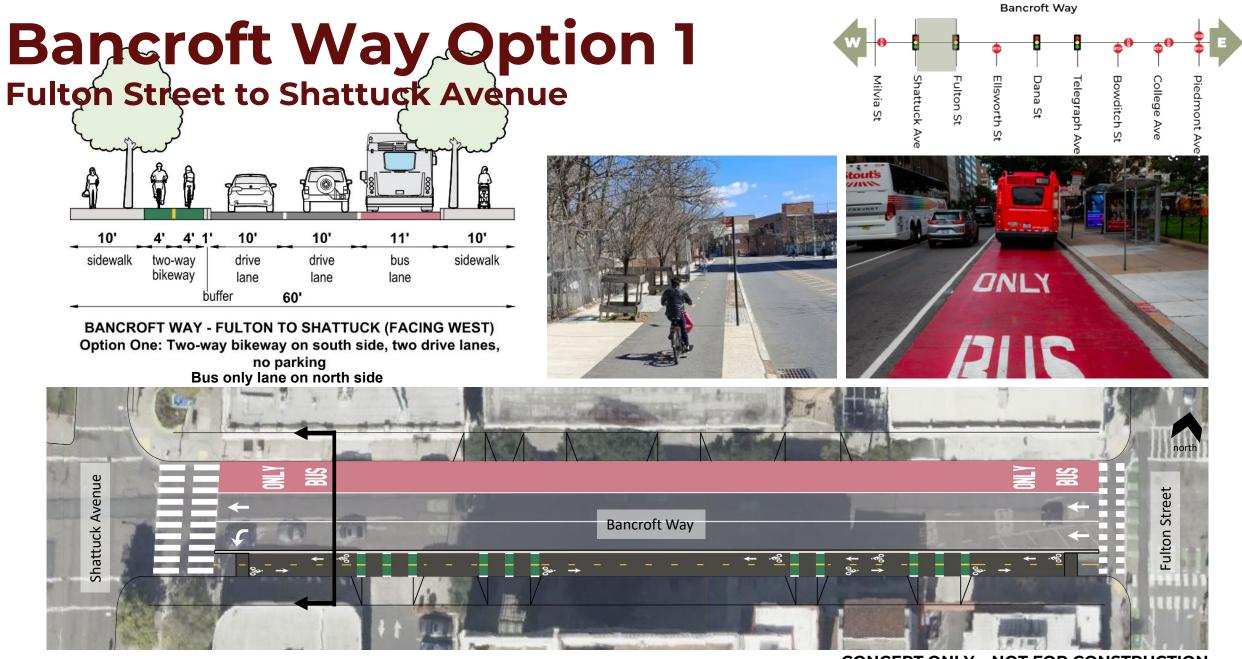
Fulton Street to Shattuck Avenue



BANCROFT WAY - FULTON TO SHATTUCK (FACING WEST) Existing



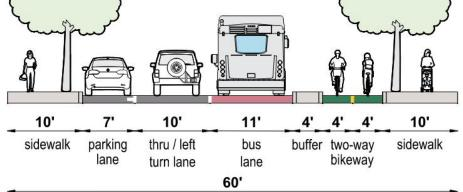




Berkeley Southside Complete Streets CONCEPT ONLY - NOT FOR CONSTRUCTION

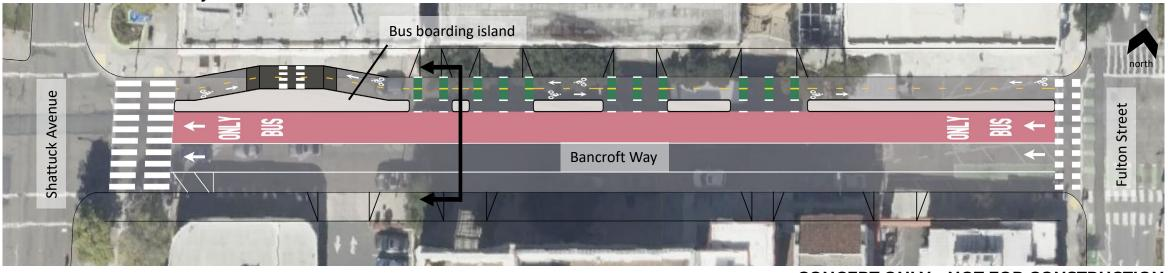






BANCROFT WAY - FULTON TO SHATTUCK (FACING WEST) Option Two: Two-way bikeway on north side, parking on north side, no dedicated left turn lane Bus only lane on north side

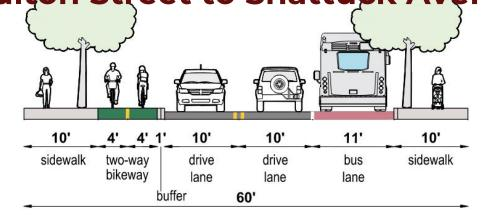




**Berkeley Southside Complete Streets** 

**CONCEPT ONLY – NOT FOR CONSTRUCTION** 21

# Bancroft Way Option 3 Fulton Street to Shattuck Avenue



**BANCROFT WAY - FULTON TO SHATTUCK (FACING WEST)** Option Three: Two-way bikeway on south side, two-way vehicular traffic, two-way vehicular traffic Bus only lane on north side





Bancroft Way

ollege

vilvia

S,



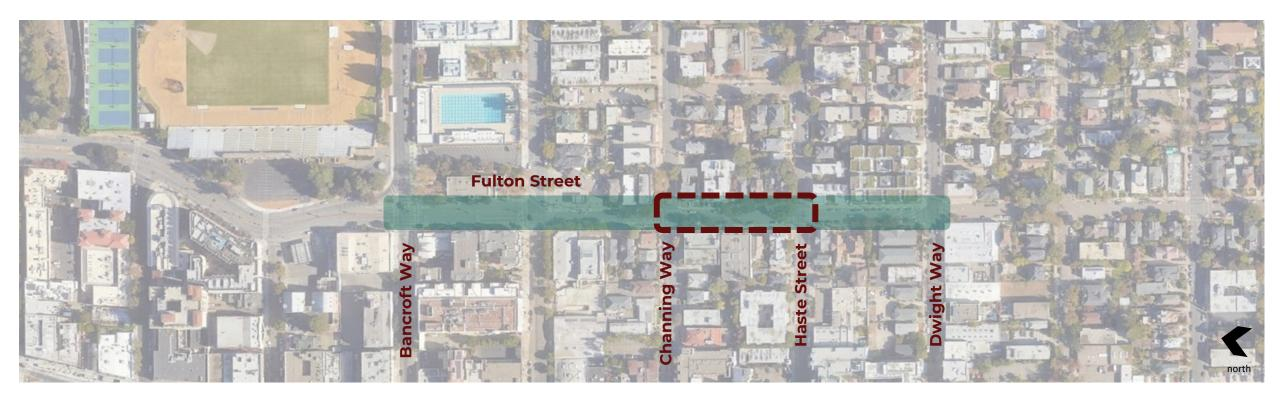
10/27/2021

**Berkeley Southside Complete Streets** 

**CONCEPT ONLY – NOT FOR CONSTRUCTION** 22

## **Fulton Street Project Area**

**Bancroft Way to Dwight Way** 



### **Project area**

\_\_\_\_\_

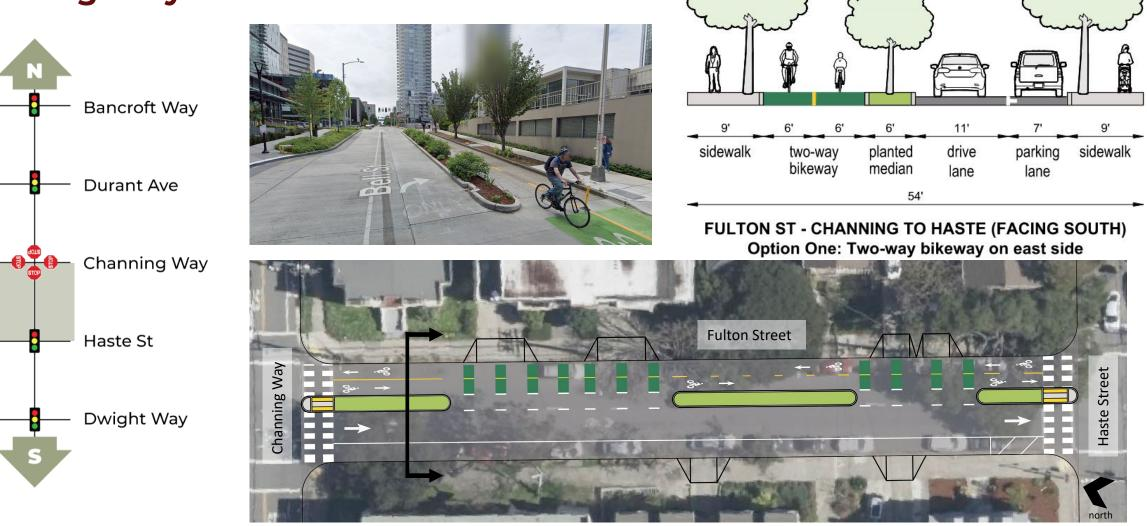
Area highlighted in presentation; concept to be applied along entire corridor

### **Fulton Street Existing Channing Way to Haste Street** Bancroft Way 11' 11' 9' sidewalk parking drive shared parking sidewalk lane lane **Durant Ave** 54' Fulton Street FULTON ST - CHANNING TO HASTE (FACING SOUTH) **Existing: Shared southbound lane** Channing Way **Fulton Street** Haste St Haste Street Channing Way Dwight Way

### 10/27/2021

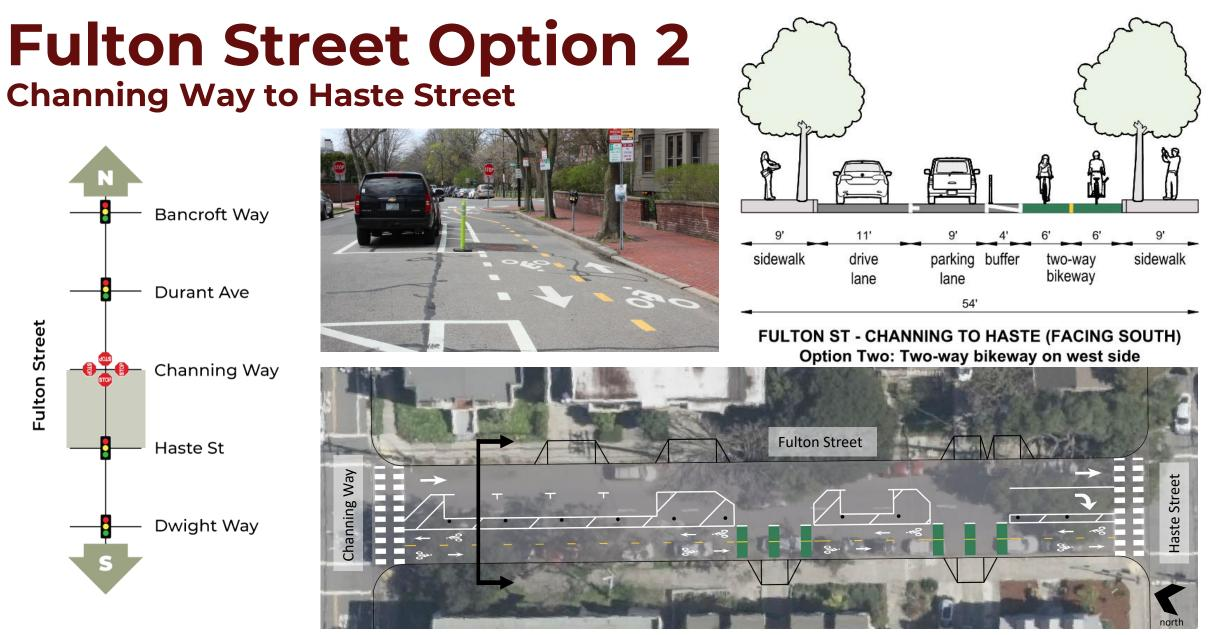
## Fulton Street Option 1

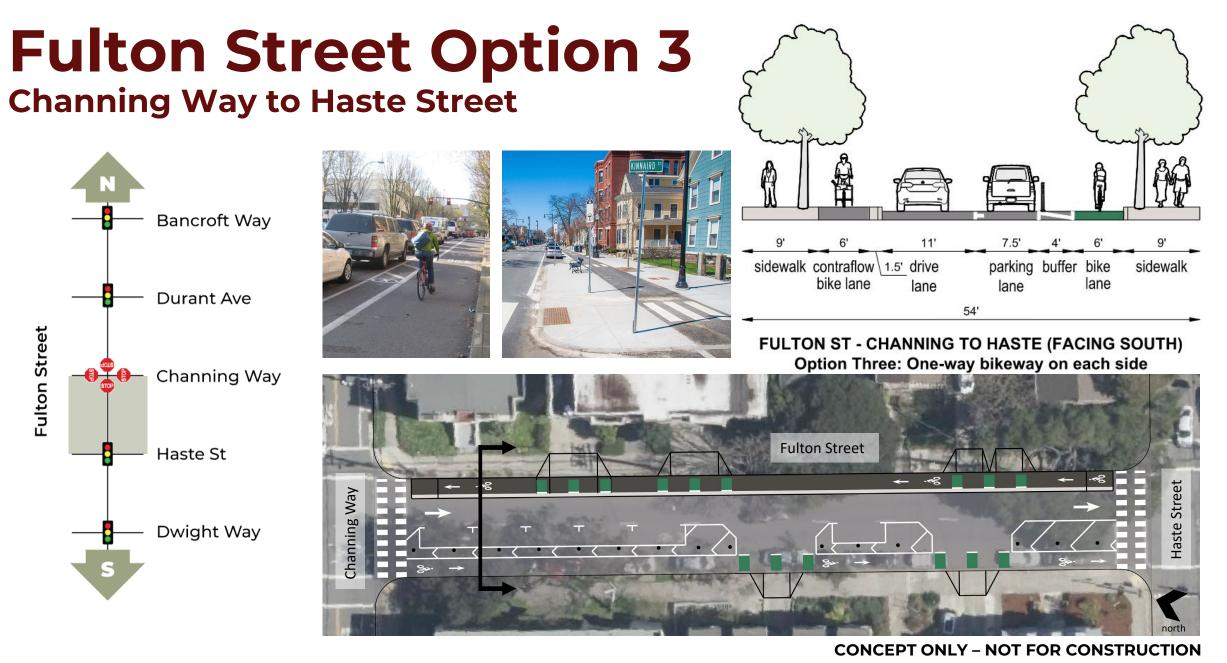
### **Channing Way to Haste Street**



**CONCEPT ONLY – NOT FOR CONSTRUCTION** 

Fulton Street





## Dana Street Project Area Bancroft Way to Dwight Way

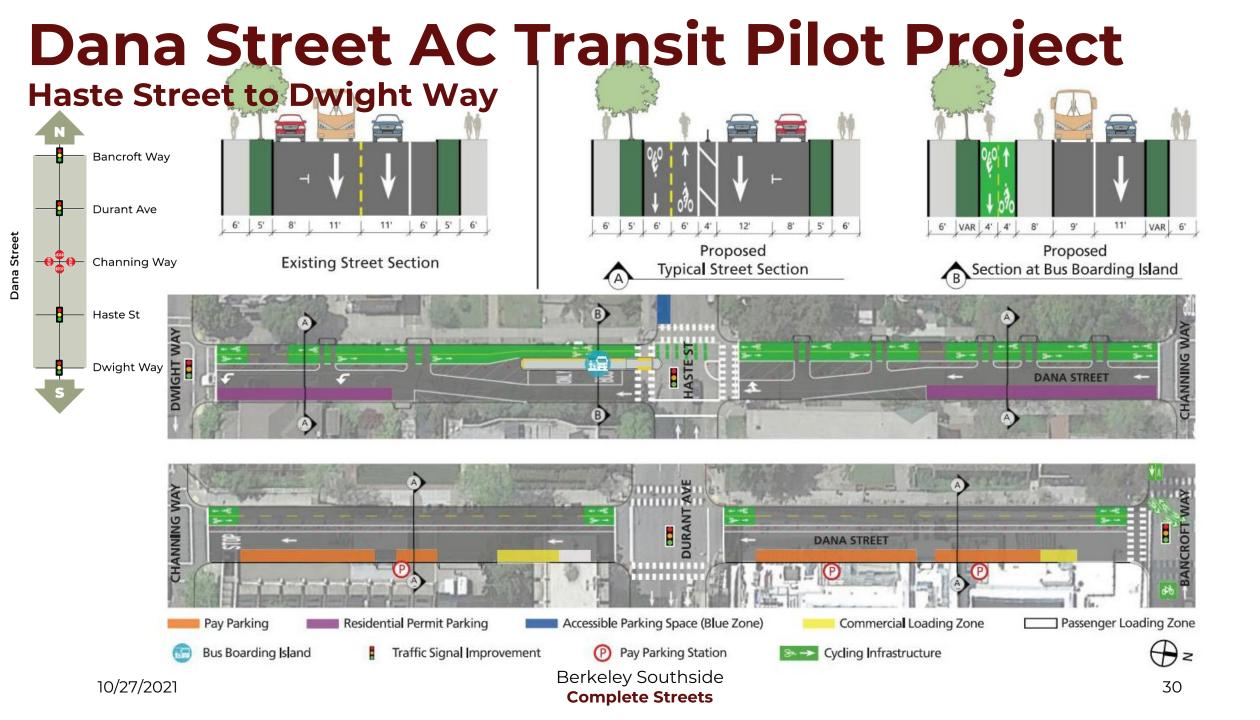


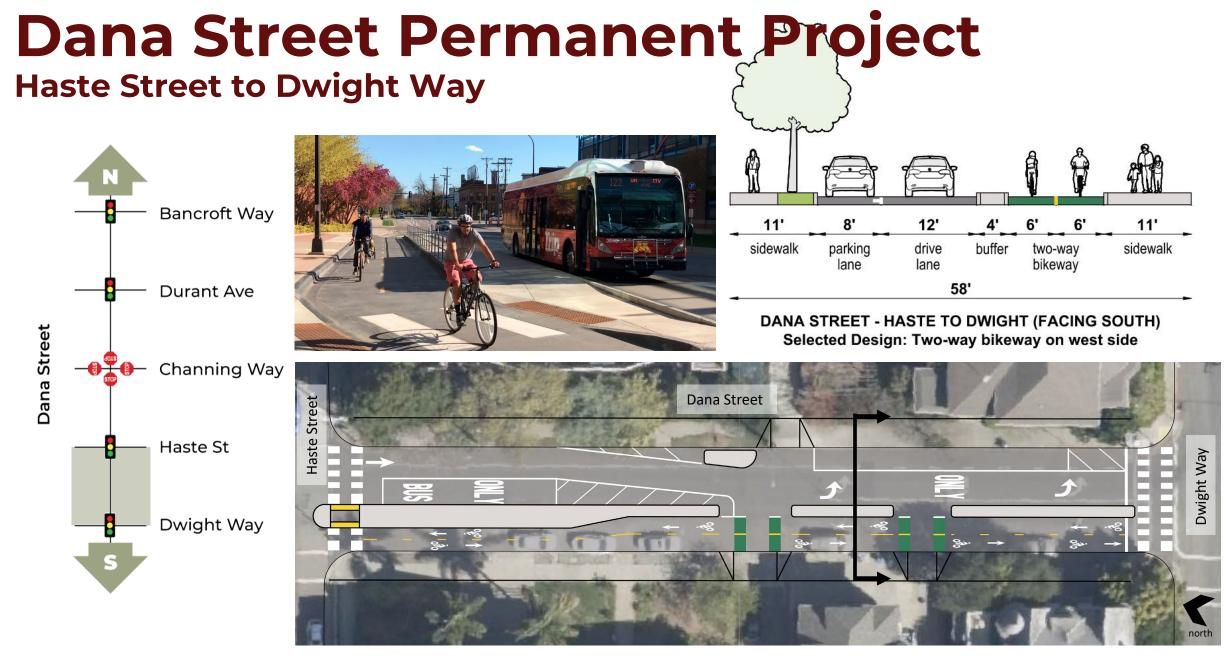
### **Project area**

Area highlighted in presentation; concept to be applied along entire corridor

#### **Dana Street Existing** Haste Street to Dwight Way a Mi AILY Bancroft Way 11' 11' 11' 11' 6' 8' sidewalk bike drive parking sidewalk drive lane lane lane lane 58' **Durant Ave** DANA STREET - HASTE TO DWIGHT (FACING SOUTH) Dana Street Existing Channing Way Dana Street Haste St Haste Street Dwight Way Dwight Way

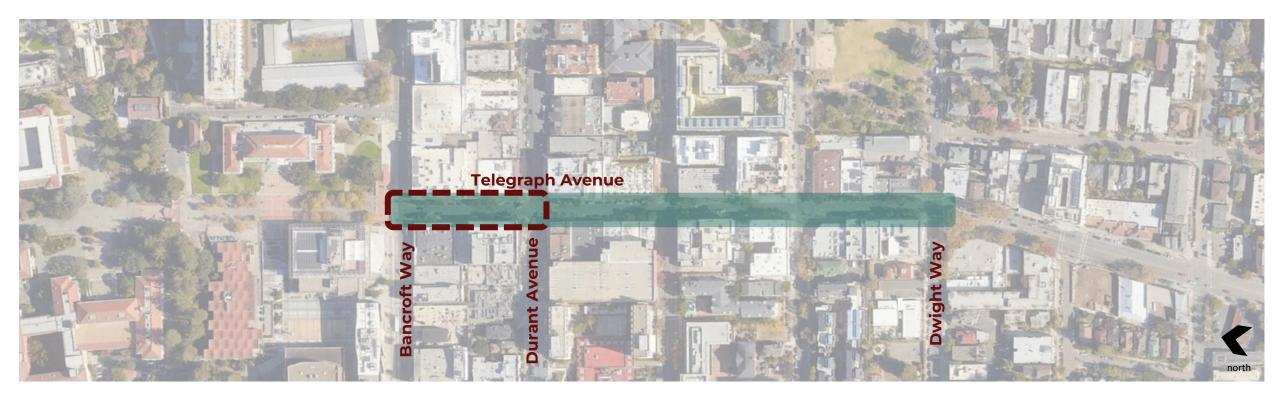
### 10/27/2021





### 10/27/2021

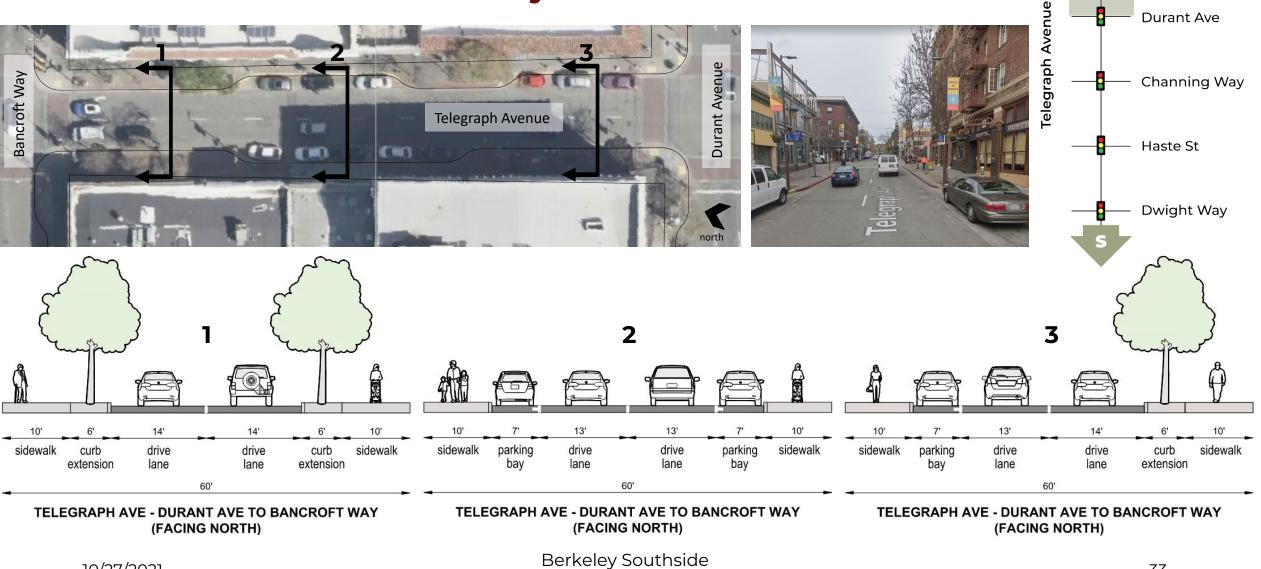
## Telegraph Avenue Project Area Bancroft Way to Dwight Way



### **Project area**

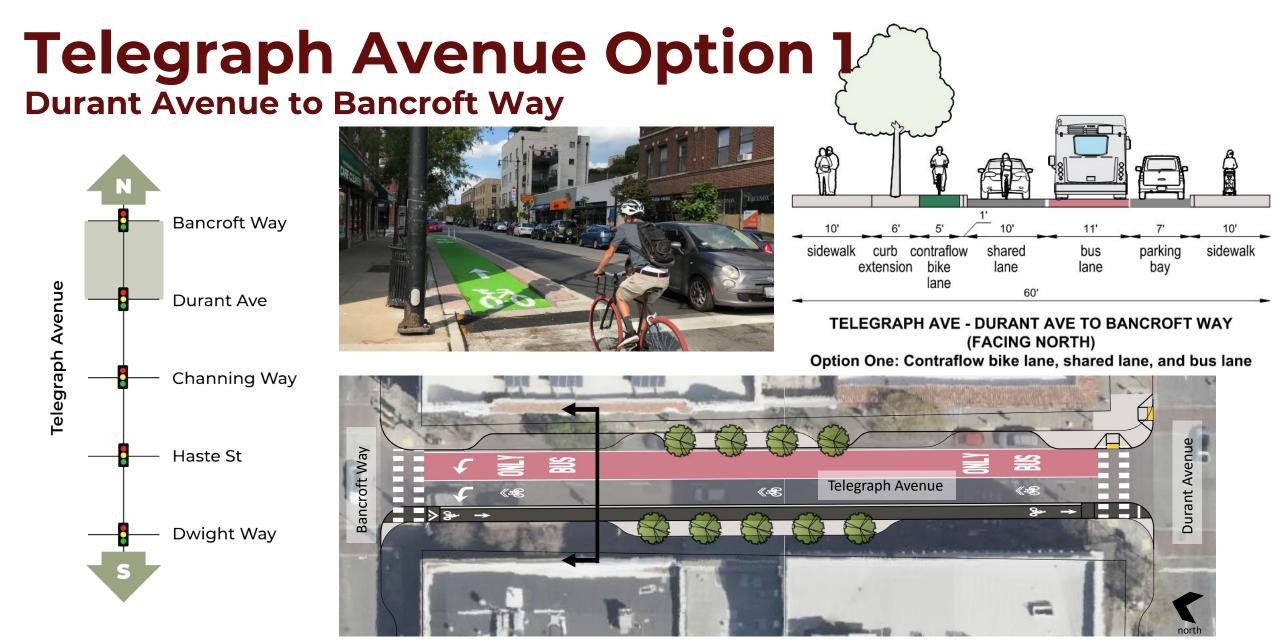
Area highlighted in presentation; concept to be applied along entire corridor

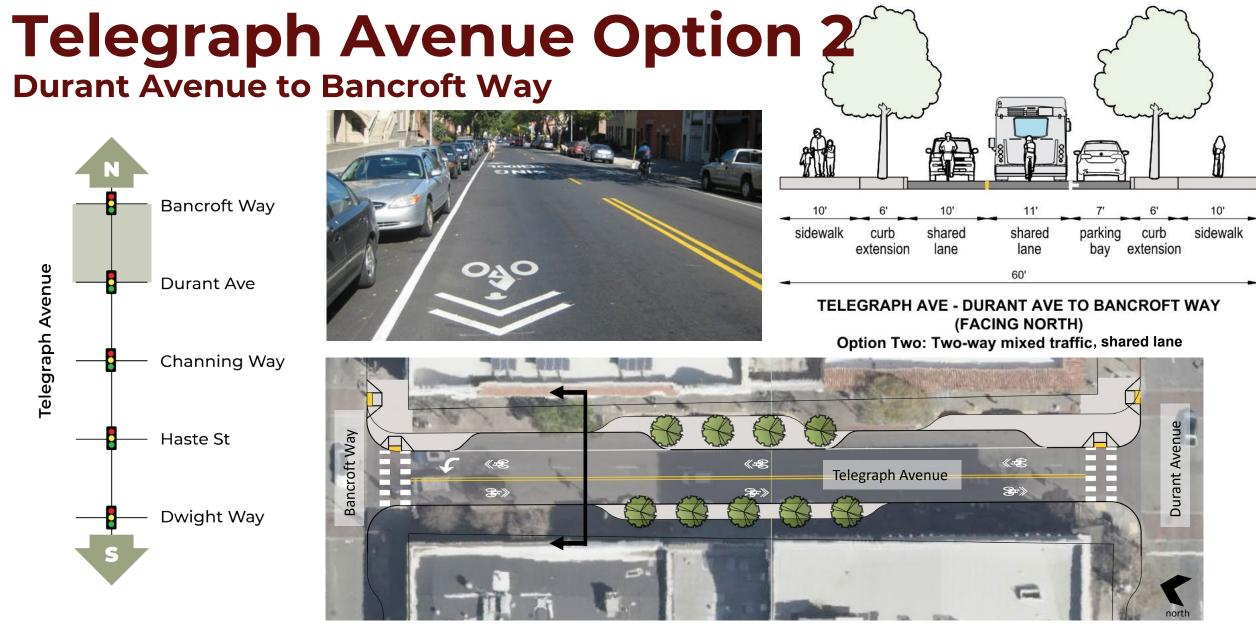
# **Telegraph Avenue Existing**Durant Avenue to Bancroft Way

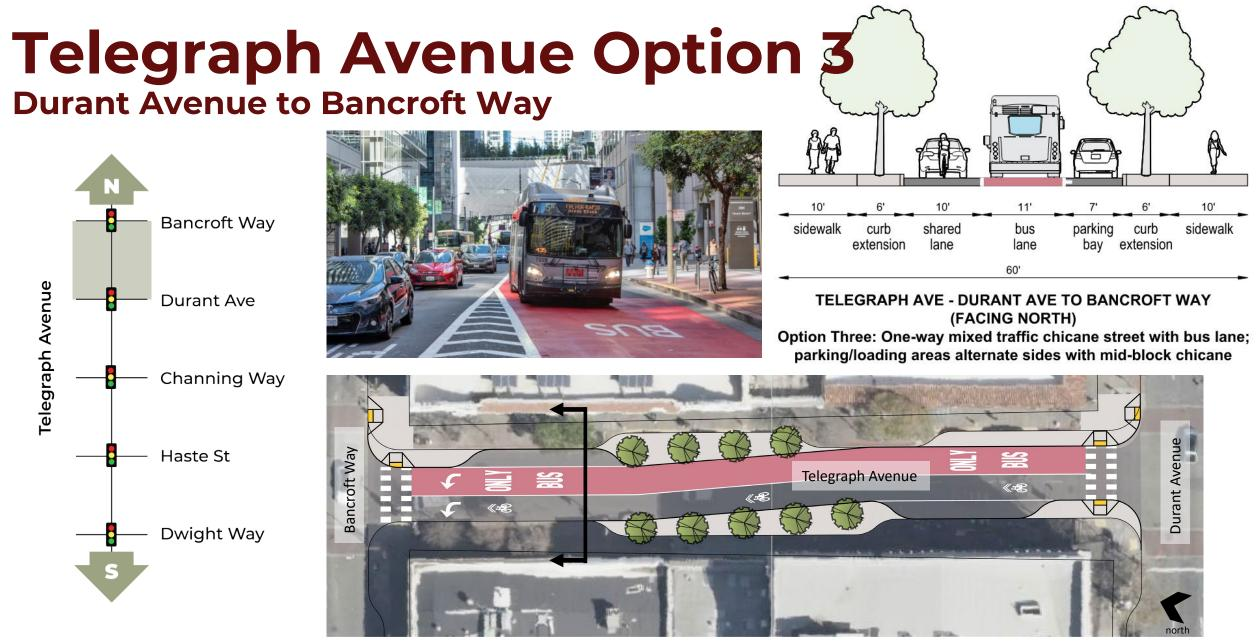


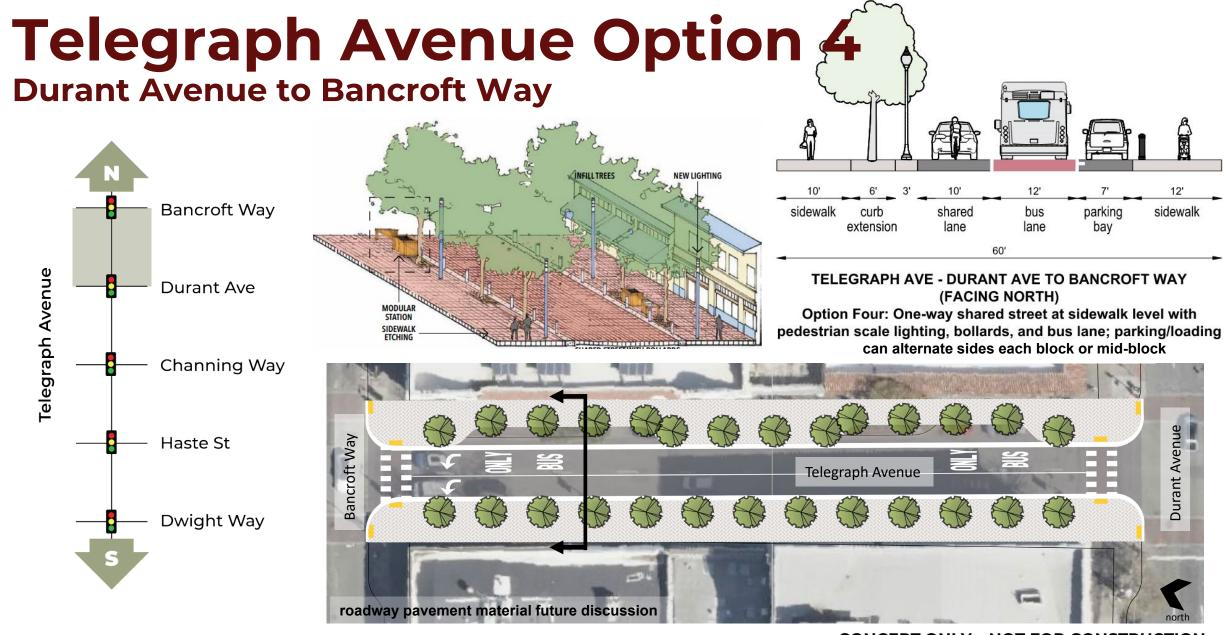
#### 10/27/2021

Berkeley Southside Complete Streets Bancroft Way










### **Next Steps**

- Complete Data Collection and Analysis
- Initiate Public Engagement
  - Institutional Stakeholder Group Meeting #1
  - Reach out to key Public Stakeholder Groups
  - Open House #1 and Public Survey
- Refine Design Alternatives for presentation to the public



## Thank you!

### More questions or comments? Contact Eric Anderson, Senior Planner, Project Manager, at <u>eanderson@cityofberkeley</u>.